

# MetroGIS<sup>\*\*</sup>

# MetroGIS Coordinating Committee Thursday, October 26, 2023



# **MetroGIS Coordinating Committee** October 26, 2023

- 1) Call to Order
- 2) Approve Today's Meeting Agenda
- 3) Approve Minutes from last meeting on June 8, 2023 Minutes are available at *metrogis.org*



# Agenda Item 3a



# Tanya Mayer Senior GIS Coordinator Metropolitan Council 2023 Polaris Leadership Award Recipient

# **CONGRATS, TANYA!**



# **Welcome New Members!**

# **Molly McDonald**

GIS Coordinator City of Bloomington

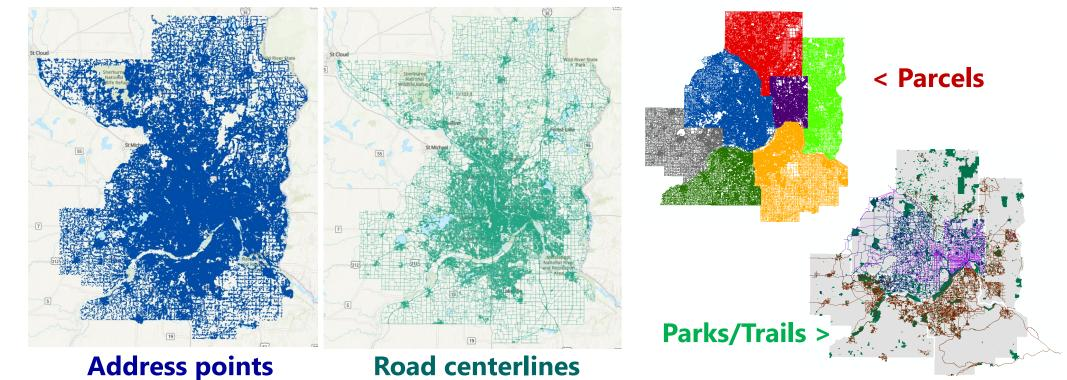
Alex Steele GIS Coordinator Minnehaha Creek Watershed District



# Why we are here:

### **#1 - Regional Datasets**

- Stable, continued, on-going, maintenance of the regional datasets
- Regional datasets remaining high quality and accurate
- Ease of access and reliability of the regional datasets





# Why we are here:

### **#1 - Regional Datasets**

- Stable, continued, on-going, maintenance of the regional datasets
- Regional datasets remaining high quality and accurate
- Ease of access and reliability of the regional datasets

### **#2 – Meet the needs of the participants**

- A place to communicate, discuss, and explore ideas
- A place to ask for what you want and need

## **#3 – Take on projects appropriate to the collaborative**

Projects and initiatives to meet our shared needs

ddress points

oad centerlines

Parks/Trails



# We are ahead of the curve, nationally: URISA (Columbus, Ohio): Oct 16-19

Minnesota's Twin Cities Metro Journey Toward Open Data & Standardized Regional Datasets

#### **Geoffrey Maas AICP GISP**



Y Ramsey County Information Services



Affiliate Faculty Humphrey School of Public Affairs, University of Minnesota



GIS-Pro Columbus





# Agenda Item 4 2023 MetroGIS Project Updates



# 4) 2023 Project Updates

# 4a – LIDAR Collection 4b – External Platform Publishing 4c – MLCCS Project Update 4d – Regional Data Provisioning (6)



# 4a - LIDAR Project Update

Woolpert has collected the Metro region as part of the Central Mississippi Region (18 Counties)

**Preliminary data is at USGS** 




Delivery of data to counties December 2023?



#### m LidarHub Lidar Plan Lidar FAQ Status Map News About 3DGeo

#### Minnesota Lidar Hub



Q Search...

Learn about lidar and the need for a new lidar collection in Minnesota. This website provides resources, plans to acquire and support lidar, and current status information for the Minnesota Lidar Plan. The website is developed and maintained by the Geospatial Advisory Council 3D Geomatics (3DGeo) Data Acquisition Committee and facilitated and supported by the Minnesota Geospatial Information Office (MnGeo), an office of Minnesota IT Services (MNIT).

#### Events / News

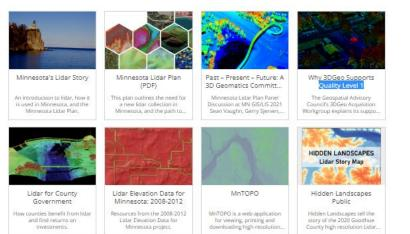
**MetroGIS**<sup>\*</sup>

Email <u>lidar@state.mn.us</u> for meeting invitation(s) when available. Please indicate which meeting(s) you would like to attend.

3D Geomatics Committee Recognized for team-managed, partner-based lidar acquisition at Geo Week. To learn more, check out this brief <u>one-page</u> information sheet.

3DGeo's GIS/LIS presentation recording is now available for viewing: <u>Past</u> -<u>Present</u> - Future: A 3D Geomatics Committee Update on Minnesota's Lidar Plan Presentation Recording.

#### Featured Resources



# https://lidarhub-minnesota.hub.arcgis.com/

# 

Metro regional datasets made available to/integrated with/published in:

- ESRI Community Basemap
- Google Maps
- Open Street Map
- HERE
- Others as they emerge



# **4c - MLCCS Project** (Minnesota Land Cover Classification System)

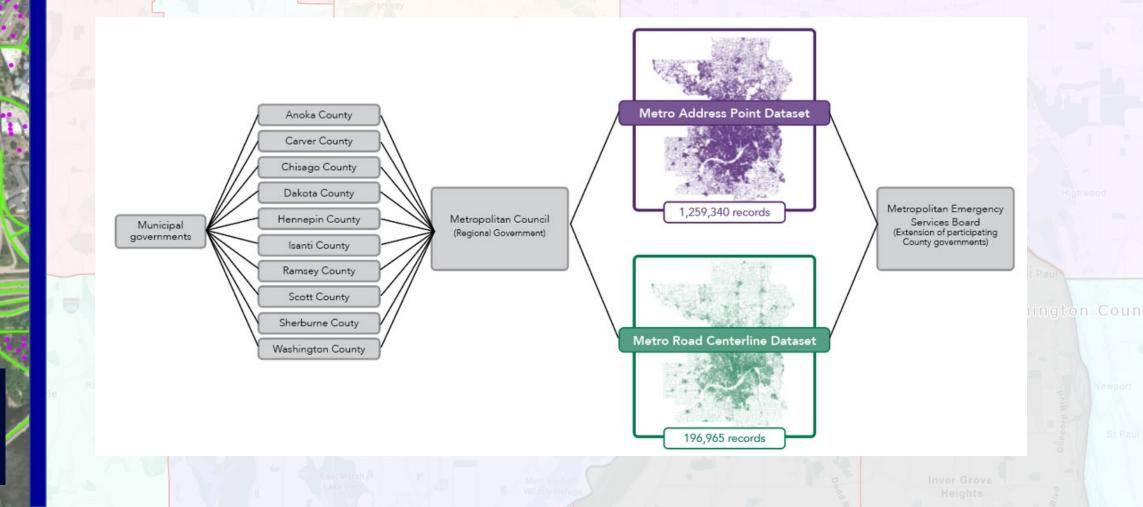
**Existing MLCCS data is from 2011 Metro region data is incomplete** 

AetroGIS

MetroGIS providing \$26,500 in 2023 toward new land cover data collection process

Contract between MetCouncil/DNR is executed Work is underway...

# 4d - Regional Data Provisioning and Maintenance




MetroGIS<sup>\*</sup>



# Agenda Item 5 2024 MetroGIS Work Plan





# **Annual Work Plan:**

- Approve in fall for next years work
- Living document
- Details on our project initiatives



#### Draft Plan proposed for Coordinating Committee review. September 2023

Approved by the MetroGIS Coordinating Committee on XX/XX/2023

MetroGIS 390 Robert Street North St Paul, Minnesota 55101 www.metrogis.org


## **Projects >> Project Template**

#### Publications Contact News & Events



Q

Search MetroGIS



Address Point Aggregation

#### **Project Templates**

Successful inter-agency projects require planning, identification of personnel and resources and clear delineation of goals and desired outcomes. The following template is provided to assist MetroGIS stakeholders to prepare and submit project proposals for consideration by the Coordinating Committee for inclusion in the annual work plan.

MetroGIS Project Proposal Template Editable Microsoft Word document (Version 3.0, August 2017)

#### **Project Proposals**

#### New Project Proposals for 2024 Work Plan:

#### 2

Examples of Past Project Submittals

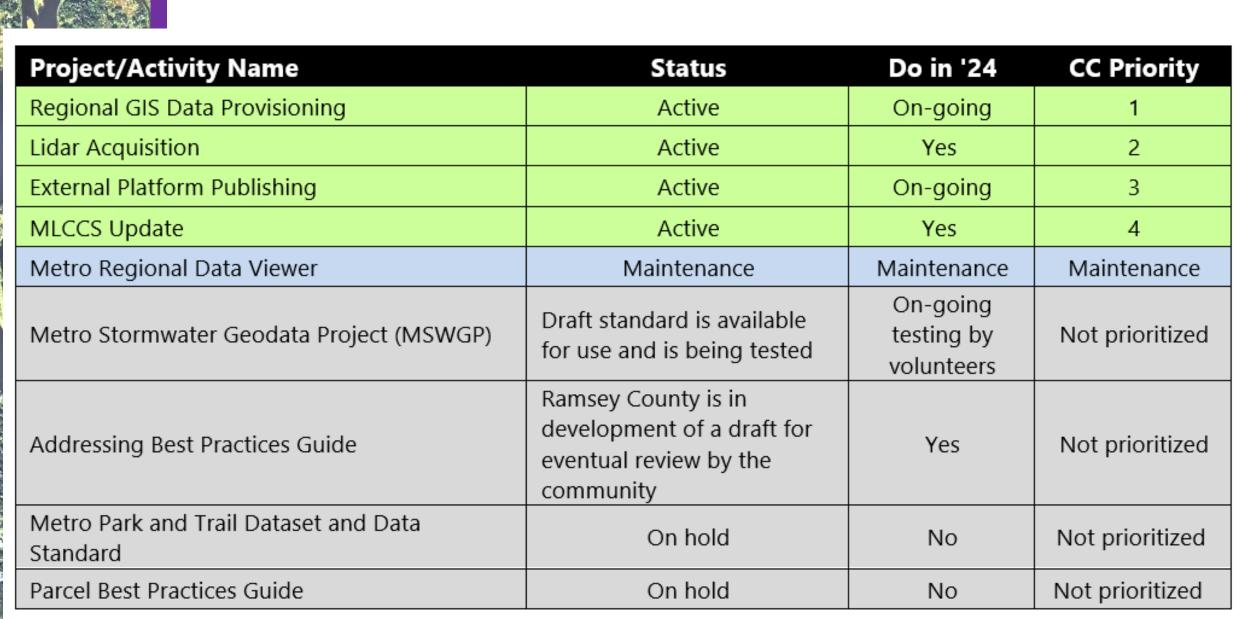
New Process for Creating MLCCS Data – updated for 2023 work plan New Project Proposal, PDF Document, revised November 2022

Regional Funding Participation in Statewide LIDAR Collection New Project Proposal, PDF Document, published 2022

Metro Address Editor Tool (WebApp Builder) New Project Proposal, PDF Document, published August 28, 2017

Addressing Resource Guide New Project Proposal, PDF Document, published September 1, 2017

MetroGIS Project Submittal and Approval Process:







## **2024 Annual Work Plan:**

## Motion to approve? Second?

# **Discussion**:

- Approve
- Amend/Revise
- Table

# Vote:

• Any against?



#### Draft Plan proposed for Coordinating Committee review. September 2023

Approved by the MetroGIS Coordinating Committee on XX/XX/2023

MetroGIS 390 Robert Street North St Paul, Minnesota 55101 www.metrogis.org

# Agenda Item 6 Regional Dataset Maintenance

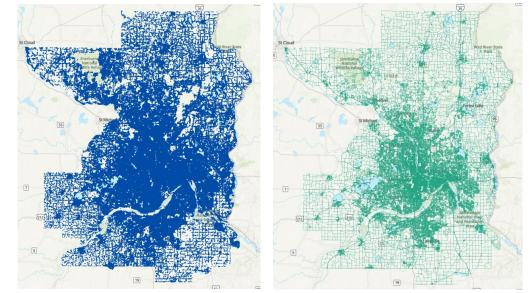




# **Regional Data Provisioning and Maintenance**

Support the mission of MetroGIS through the continued availability of...

- Standardized
- Authoritatively-sourced
- Complete
- Accurate and timely
- Relevant, and
- Publicly available



... geospatial datasets for the metropolitan region.



# **Four Priorities**

1- Address data content items inhibiting regional data from being integrated into ESRI's Community Map Program and World Geocoding Service

2 - Implement improvements to MetroGIS data validation process & GAC standards compliance

3 - Document ongoing address and road data workflows, including NG911 connections

4 - Identify roadblocks to sustaining the regional Road Centerline and Address Points datasets long term



# **Priority 1:**

### Address data content items inhibiting regional data from being integrated into ESRI's Community Map Program and World Geocoding Service

- $\checkmark$  Work sessions with data producers
- $\checkmark$  Data clean-up, tool enhancement, testing and implementation
- $\checkmark$  Live implementation of tool enhancements
- **□** Final address duplicate check at Metropolitan Council
- □ Re-submission of regional address points to ESRI
- Better understand data flow from National Address Database into ESRI Community Basemap and World Geocoding Service



Implement improvements to MetroGIS data validation process & GAC standards compliance

- ✓ Updated validation tools rolled out to data producers
- ✓ Full transition to new tools
- ✓ Improved, proactive regional process error report rolled out on the Regional Data Viewer



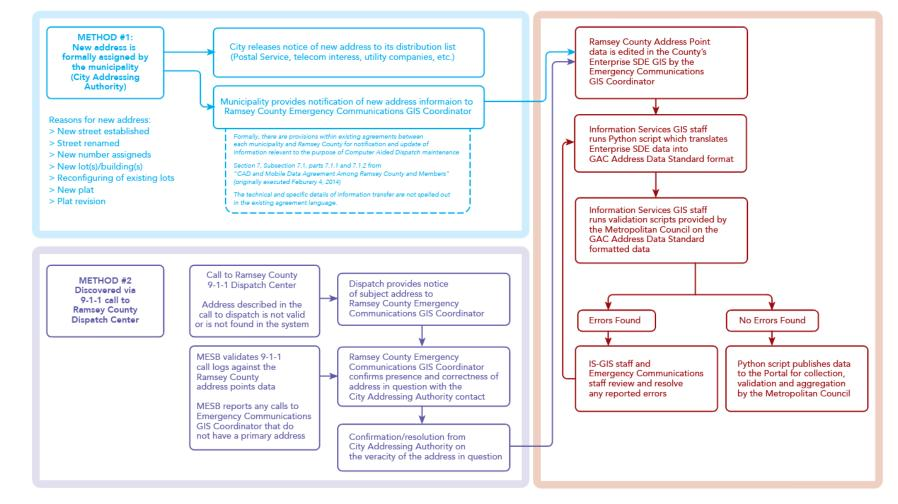
### **Document ongoing address and road data workflows, including NG911 connections**

- City-County data workflow documentation using Ramsey County template as a general guide
- Metropolitan Council MetroGIS aggregation/validation/posting workflow
- ✓ NG911 data workflow (MESB)
- ✓ NG911 and GAC data workflows (MnGeo/DPS)



# City-County Workflows Address Point Process



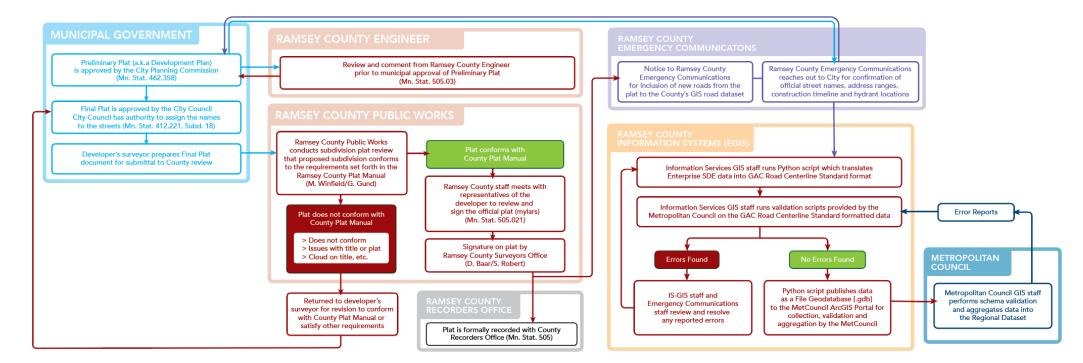




### **City-County Workflows**

# **Road Centerline Process**

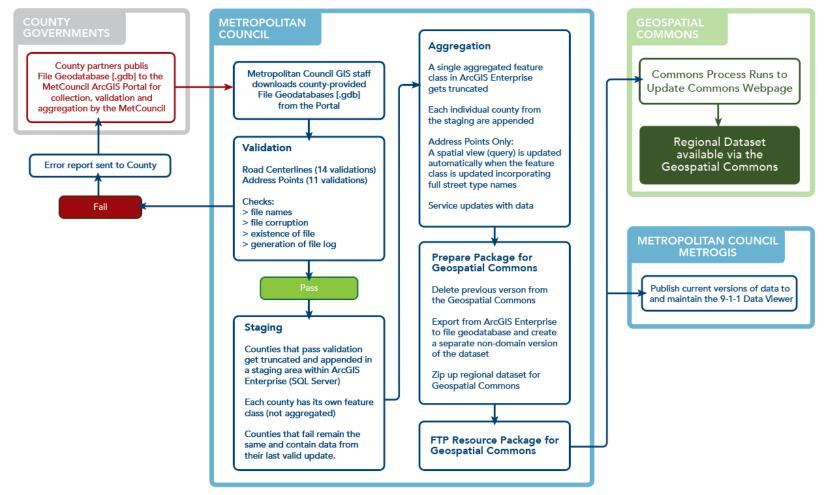






### **Regional Workflows**

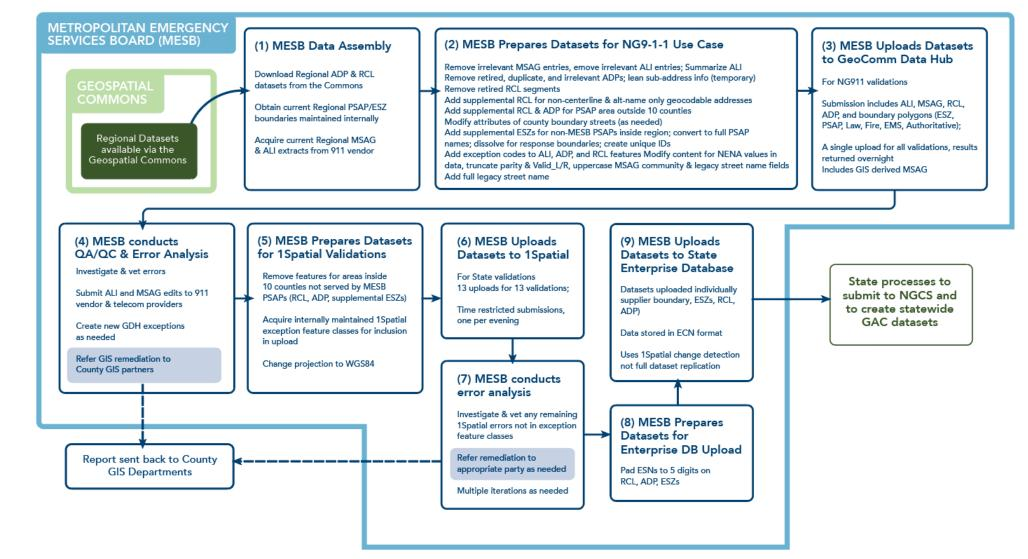
#### Metropolitan Council Regional Dataset Process





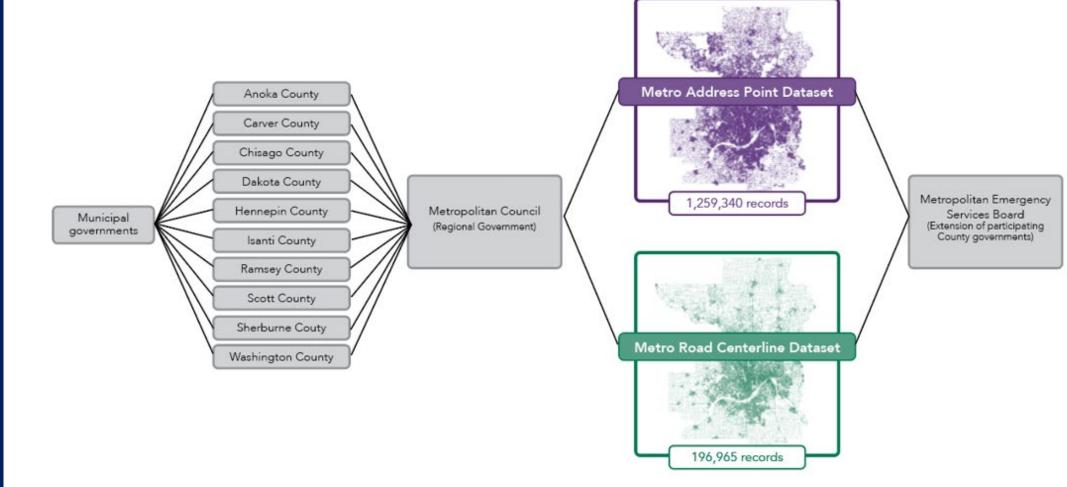
### **Regional Workflows**

## **MESB Process**





### **Regional Workflows**





Identify roadblocks to sustaining the regional Road Centerline and Address Points datasets for the long term

**Review of inter-governmental agreement language** 

**Updating as needed** 

Appropriate level of leadership to be knowledgeable and 'sign off' on them

# 7) Lightning Round



# 8) Adjourn

